

# Scalable geospatial 3D client applications in X3D Interactive, online and in real-time

Dipl.Inform.Univ Peter Schickel
CEO Bitmanagement Software
Vice President Web3D Consortium, Mountain View, USA
OGC/Web3D liaison manager

Presentation

25.03.2014 www.bitmanagement.com



### X3D Geospatial Software



#### Technology:

Mapping geospatial 2D and 3D data at the correct location on a 3D globe automatically.

#### Perception:

Seamless zooming from map overview to ground level and Building interior with The same online software.



### **Bitmanagement Customers**



#### Industry adoption

375+ direct customers

Users of applications in the millions

Involved in future-oriented R&D



### Create once – run anywhere Hardware Independent



Windows



Linux



Cave **Systems** 



IPad, Ipod



**Android** 

Mac



Stereoscopic devices



web browsers

www.bitmanagement.com



## **BS Contact GEO - BIM Online Viewing**

#### BS Contact GEO from Bitmanagement.com

Fast C++ 64-bit 3D Client plug-in for online city content on Windows, Linux, Mac



Native X3D: Geo node support with Octrees and tiling scheme. Native CityGML: EPSG code positioning and 200 map projections on the fly. LOD 4 city visualization: Highly detailed city visualization >= 10 cm detail.

BS Contact/





### Speed comparison

Reference implementation vs Industry product

X3DOM
Java Script WebGL
Frames per second: 36



X3DOM 25 pans Frames per second: 1

25 pans FPS: 1902

**BS** Contact

BS Contact 215 pans FPS: 637



## **BS Contact Mobile Android and Apple iOS viewing**

## BS Contact Mobile from Bitmanagement.com for iOS and Android





See the video demo

#### http://www.bitmanagement.com/en/products/mobile/ios

#### **BS Contact iOS:**

Fast X3D online visualization on Apple iPhone, iPod, iPad with SDK.

#### **BS Contact Android:**

Fast X3D online visualization on

Google Android devices.





#### **BS Content Studio Tool**

Production tool for easy animation of 3D from CAD and GIS



With "BS Contact Studio" working time to create 3D environments is reduced by 80 % and less skills in 3D graphics are required."

Author once - deploy anywhere -

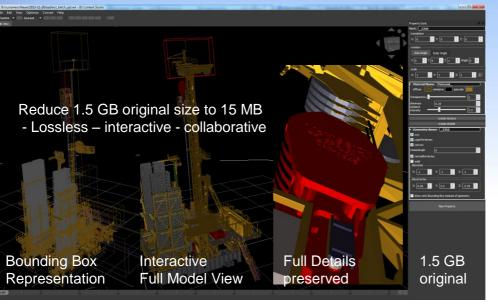
Windows, Mac, Linux, iOS, Android, IE, FF, Chrome, Safari, HTML5 / WebGL.





### BS Contact 3D Engine

Best in class online X3D viewer



Huge Models

Automated Geometry instancing

Geometry Culling

Real-time walk-through of full model

Full detail and Meta-data preserved

Output for the Interactive 3D Web



## Daimler Automotive Internet Vehicle Navigation



- 2D/3D map-view, 3D globe view, 3D birdsview, 3D streetlevel view, 3D interior view, LOD 1- 4
- Visualization of 3D routing
- Mixing of video, audio, flash and html embedded in 3D scenes
- Interactive zooming, panning, flyover, 6 degrees of freedom navigation of users
- Points of interest, landmarks, tourist information
- Robust and adaptive Internet retrieval, content streaming, local cashing
- Night vision and weather



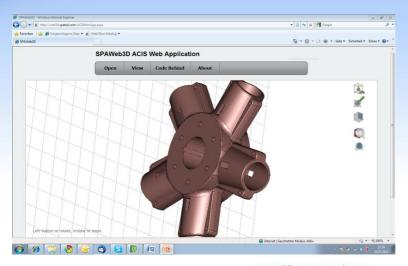








#### Webinterface to ACIS Kernel



#### Technology:

The ACIS Kernel sends X3D models to the BS Contact client for visualization. The scene graph can be manipulated remotely.





## Municipality of Vienna Interactive Citymodel









www.bitmanagement.com

#### Technology:

Complete cities can be visualized in realtime with BS Contact Geo on the Internet.

#### Perception:

Highly detailed appearance of the 3D city. High accuracy showing trees, building sites and fully textured houses.



### **Selected Geospatial Applications**








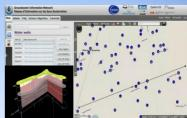




**BERTELSMANN** 















### Interactive Cities on the web



Prague 19.947 Triangles

Stockholm Ca 190.000 Triangles

www.bitmanagement.com



### 3D cities – realtime view



www.bitmanagement.com

#### Technology:

Complete cities can be mapped in 3D automatically by flyover and visualized in realtime with BS Contact Geo on the Internet.

#### Perception:

Highly detailed appearance of the 3D city. High accuracy showing trees, building sites and fully textured houses.



#### Bertelsmann – 3D Earth





## Interactive Soccer Game - HSV Soccer Arena















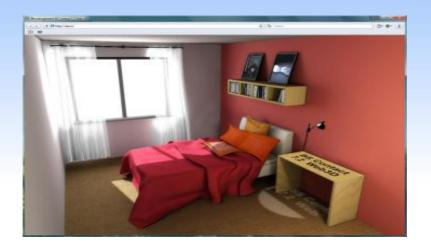
## Visualization Outdoors

and Indoors





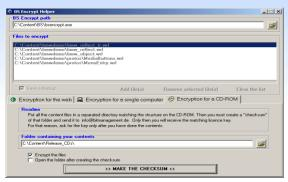
### Interior visualization



www.bitmanagement.com



## BS Encrypt – Content Encryption with strong security



```
1 BSCRYPTO@hö*z7Ö=lHû. ¥þ4Çl'î#
2 ܼ?Ì!ýl,WfÓ'(âàÎÍRĐóMà=W<Lclz
3 ê¥áäÖBndÒ)l#l°_B&b'ªiX+|jP=lB
4 9t4q±wÓõlIl@DXiMåªh,îl>Fqiz4J
5 ĒlÕææl@)bèn9S·El- µw¬]êýmíÅly
6 £%ll*liÖlØ_G}c]-lÛ®*xò¾EZ
7 [<I,m~xl~ä|þxåcæÄ»ilBådÇÁ{öù
ZVBÚÝx¬ÓælH~ãÁlN.²JÚRp?Ö9a Ð1
(?àCKN-l Óm¥GS.Ü&lR& lÅyê± l
10 &z_úólÃãtll±z÷Üöml2üO*OlÉíð*
11 a}T4ZÖûbN®y¶;ll*l"Ulè+vðæ′bºĒ
```



## Bitmanagement Rapid Enviroment Building



#### Technology:

3D environments can been constructed within hours semiautomatically from 2D Satellite Images.

#### Usage:

Missions can be rehearsed in multiuser sessions over the internet.



### Comparison 3D PDF vs X3D

|                  | 3D PDF                   | X3D                          |
|------------------|--------------------------|------------------------------|
| CAD Viewer       | Acrobat XI Pro           | BS Contact                   |
| CAD Files        | BREP and Tesselation     | BREP, Spline and Tesselation |
| ISO Standard     | Yes                      | Yes                          |
| Security         | Encryption               | Encryption                   |
| 3D Measurements  | Yes                      | Yes                          |
| 3D Comments      | Yes                      | Yes                          |
| Compression      | Only zip grade.          | X3D binary better            |
| Web enabled      | No. All Data needs to be | Yes. Data distributed on     |
|                  | local.                   | servers.                     |
| Interactivity    | Only basic               | Fully interactive            |
| Platform support | Windows, iOS (?)         | Windows, Linux, iOS,         |
|                  |                          | Android, Mac                 |
| Taylor made APPs | No                       | Yes                          |
| Multi-User       | No                       | Yes with BS Collaborate      |
|                  |                          | Server                       |

Bitmanagement's X3D Technology can do similar things as 3DPDF and much more.

#### Advantages:

Fully Interactive Fully Web- Enabled Cross-platform:

Windows, Mac iOS, Android

Cross-browser: IE, Chrome, FF, SF



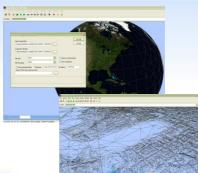
## BS Tiler Automated preparation of data

Automatic tile building and optimization for fast rendering of data derived

from point clouds, models and imagery

Import of elevation grid data, grid textures and vectors

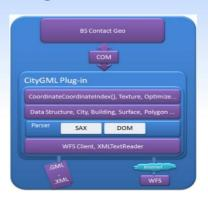
- Import of ESRI \*.shp-files
- Triangulation and tile building
- Automatic level of detail (LOD) optimization
- Data reduction
- Tile edge optimization
- Output texture formats: JPEG, JPEG 2000, PNG, TGA
- and publish exemplar hybrid content





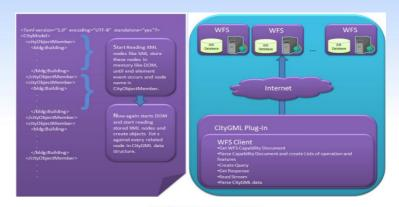
## Reading native CityGML Streams - online and offline







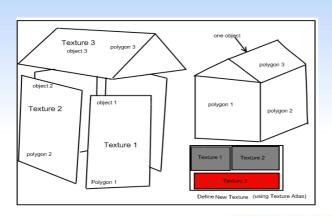
## Parcing of large data, on the 3D earth.

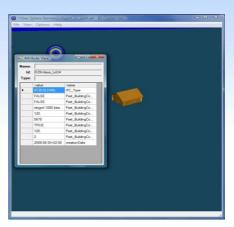




## **Fast Rendering Optimization**

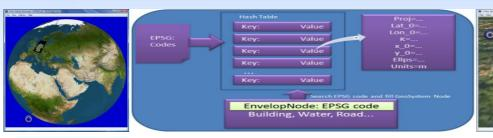
### Combining Textures - keeping Metainformation







## Automated coordinate Transform and positioning on 3D Globe using EPSG Codes







## CityGML databases and X3D visualization go hand in hand



www.bitmanagement.com



### BS Contact 3D Engine-Your window to your data

Bitmanagement is uniquely suited with existing know-how and X3D software to elaborate a central and holistic view on your 3D data.

This makes the **life cycle** of your data, with **actual** states, **planning** states and **alternatives** interactive, web-enabled, visible and usable.

www.bitmanagement.com



## Bitmanagement 3D Software – Your 3D engine and tools

Bitmanagement Software GmbH Oberlandstr. 26 82335 Berg near Munich Germany

E-Mail: Peter.Schickel@bitmanagement.de

Phone: +49 8151971708