

CARTO BOF SIGGRAPH 2021

The Web3D Consortium

www.web3d.org

www.webx3d.org



Outline

- 1. Web3D Video (Mike)
 - a. Presentation layer
 - b. Standards-oriented, long-term
 - c. Power of SDOs, community
- 2. VT
 - a. Virtual Fields trips
 - b. Urban design
 - c. Mirror Worlds (3DBBurg)
- 3. Versar
 - a. Video (John) Annapolis : data & application dive

Web3D.org

The Web3D Consortium

- Not-for-profit Standards Development Organization (SDO)
- Members dedicated to the portability, interoperability, and durability of interactive 3D content
- Geospatial Working Group:
 - Science
 - Education
 - Facilities
 - Interoperability for Enterprise geospatial 3D...



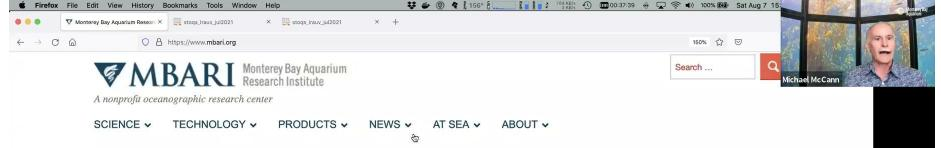
The Web is our platform:

X3D Anywhere!

- 3D + VR + AR Capable
- Runs on multiple devices (Phones, tablets, desktops, caves)
- Used in multiple domains (Medical, Geospatial, 3D printing/scanning, CAD and more)
- Interaction
- Animation











eDNA sampling is a method for identifying species of interest—both non-native and for conservation—in aquatic ecosystems without the need to sample the organism. Learn more about the process on our new interactive eDNA web page.

Web3D Standardization Process

Volunteers and Members work together on Standards

Web3D Working Groups:

X3D
Medical
Geospatial
Mixed Reality
Heritage
Semantics
Design Printing & Scanning
Web3D UX

SDO Partnerships:











X3Dv4

- Drafts released @ last 2 SIGGRAPHS
- Now into ISO Process
- GLTF & PBR
- Web Audio
- DOM API



Member Highlights

X3D Mashup of Mars Perseverance landing worlds with real NASA data!

Created by Dr. Andreas Plesch:

- https://andreasplesch.github.io/Mars2020/3dmap/index.html
- https://andreasplesch.github.io/Library/Examples/Mars2020/index.html








Extensible 3D (X3D) @ The Visionarium Lab

- Application-independent
- Platform independent
- International Standard
- 3D graphics with WWW technologies



3D Blacksburg







3D Blacksbur

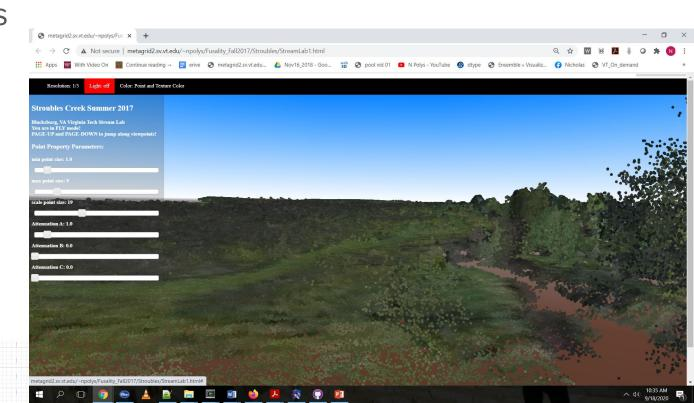
Town Planning: collaborative design review sessions



2020: Best Paper @ Web3D 2020

Point Properties in X3Dv4!

Efficient point-splatting method



AgroForestry

VT AgroForestry Class:

Student design project

With photospheres



USDA Professional

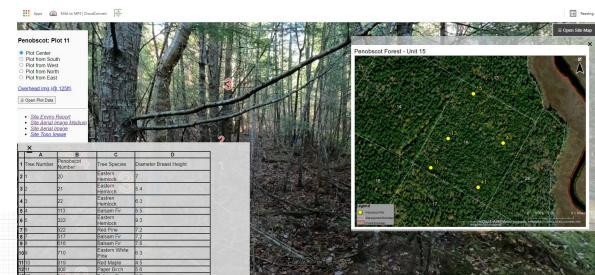
Pivoting to online training

USDA Advanced
Silviculture Program is
usually a 2 week on-site
intensive course

6 forests, dozens of plots captured w 360-degree photospheres

DAMN pendic!





Appalachian Trail

Appalachian Trail Conservancy: Viewshed Analysis



https://www.roanoke.com/news 86080-f099-5bf9-b010-db77da



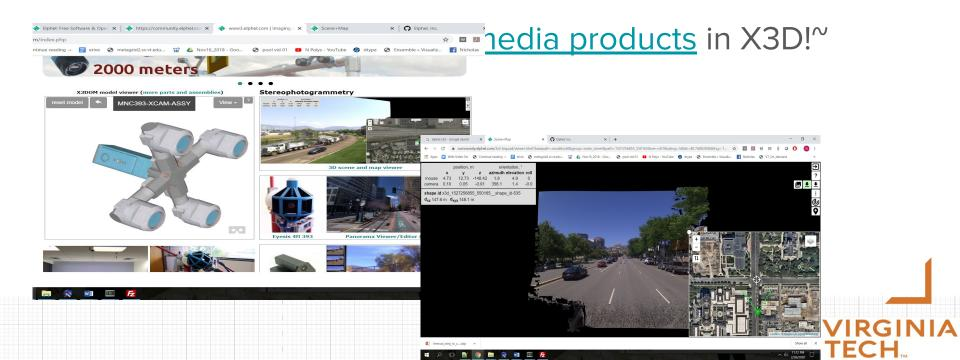
Forward

- Virtual Watershed project exhibition and installations this Spring
 - MIrror worlds with videospheres, images, and information
- Work with Web3D and OGC to increase interoperability and efficiency
 - Geopackage support
 - 3D Tile support



More Cool examples

Elphel using open standards and open source!



More Cool Examples

PointFuse X3D export









US Navy Facilities: Worldwide

- X3D Database
- X3DOM client







- √ Interactive 3D Models in Geospatial Context
- √ High Velocity Group Learning Environment







Web3D BOF Today @ 12 PDT!



References

- Polys NF, Sforza P, Hession WC, Munsell J. Extensible experiences: fusality for stream and field. InProceedings of the 21st International Conference on Web3D Technology 2016 Jul 22 (pp. 179-180). ACM.
- Polys N, Hotter J, Lanier M, Purcell L, Wolf J, Hession WC, Sforza P, Ivory JD. Finding frogs: using game-based learning to increase environmental awareness. InProceedings of the 22nd International Conference on 3D Web Technology 2017 Jun 5 (p. 10). ACM.
- Polys N, Newcomb C, Schenk T, Skuzinski T, Dunay D. The value of 3D models and immersive technology in planning urban density. InProceedings of the 23rd International ACM Conference on 3D Web Technology 2018 Jun 20 (p. 13). ACM.
- https://roanoke.com/news/education/higher_education/virginia_tech/researchers-use-virtual-reality-gis-data-to-enh ance-trail-management/article ac186080-f099-5bf9-b010-db77daef89e8.html

